www.dosm.gov.my

PRIME MINISTER'S DEPARTMENT DEPARTMENT OF STATISTICS MALAYSIA **NEWSLETTER**

DOSM/BMP/7.2022/Series 23

IMPACT OF FLOODS ON INDIVIDUALS

(CASE STUDY: KAMPUNG KASIPILLAY, KUALA LUMPUR*)



- □ This survey is conducted to measure the impact of floods in terms of categories of damages as well as the value of damages and losses for affected areas.
- □ The information is obtained from the individuals through face-to-face interviews on 12th January 2022.
- □ Kampung Kasipillay is one of the affected areas in Kuala Lumpur, due to floods on 18th December 2021.



MAP OF SURVEY AREA: KAMPUNG KASIPILLAY, KUALA LUMPUR



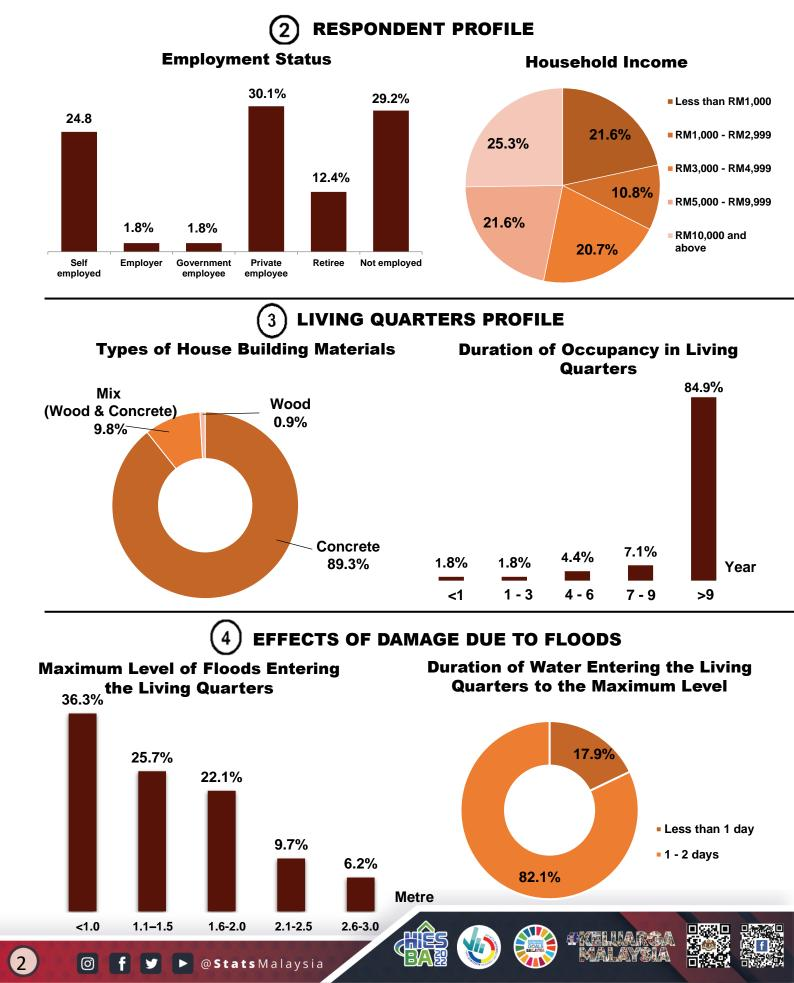
*Note: The presented analysis is based on respondents who participated in this survey and cannot be generalized to represent the overall views of flood victims in Kampung Kasipillay, Kuala Lumpur. It should be interpreted with caution to assess the impact of floods and not as an official statistics. However, it can be used to support in reflecting the current flood situation in Kampung Kasipillay, Kuala Lumpur. DOSM is not responsible on any implications of using the statistics.

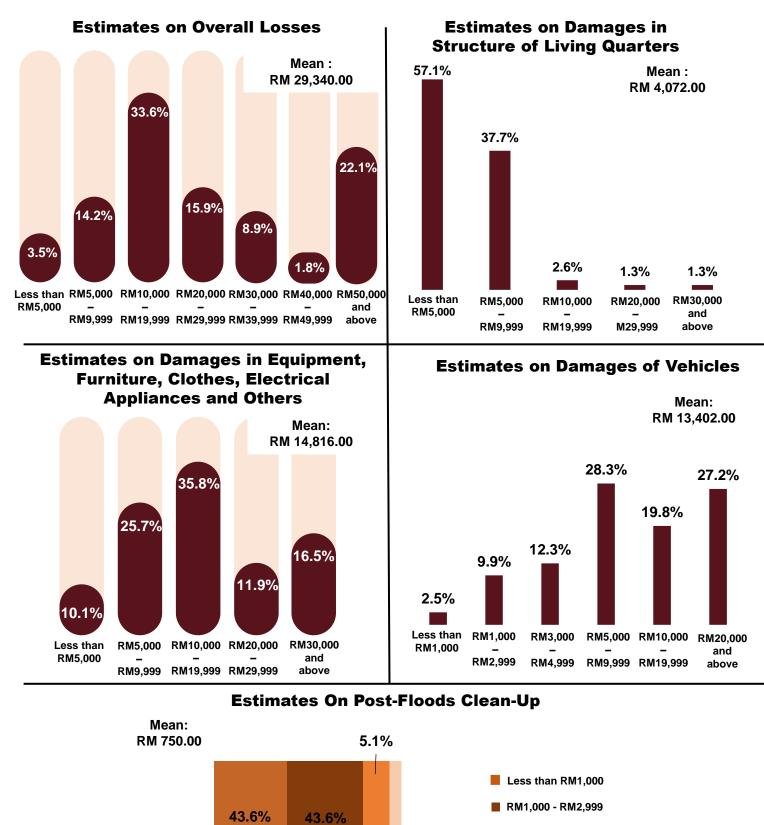


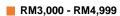
1









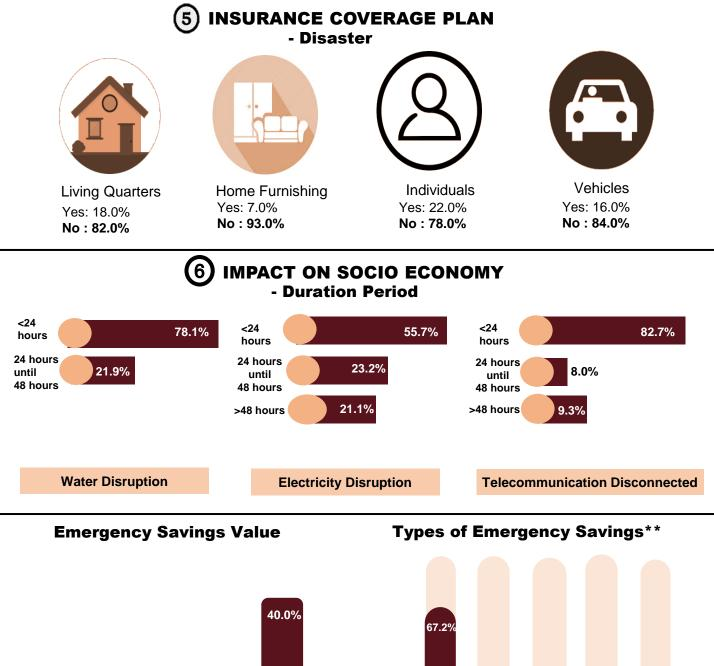


RM5,000 and above

7.7%

🗿 🧗 🎔 🕨 @StatsMalaysia







8.3%

Current Insurance Share Gold Savings Coverage Unit Investment Plan


1.6%

1.6%

21.3%

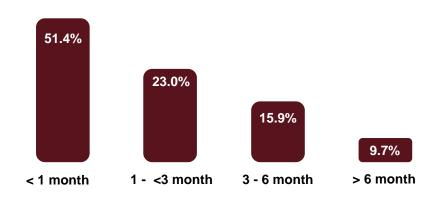
None

**Note: Respondents can answer more than one type of emergency savings.

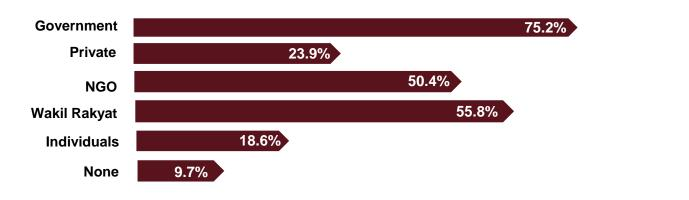


4

Duration Period for Returning to Normal Life



Corporate Social Responsibility (CSR) Assistance Received**



Government Aid Recipients (Asnaf, Baitulmal, TEKUN and others)

5

Types of Assistance Required**

